Welcome!

Nova Road (S.R. 5A) at Miles Drive Safety Improvements

Public Meeting Thursday, February 3, 2022





Project Location



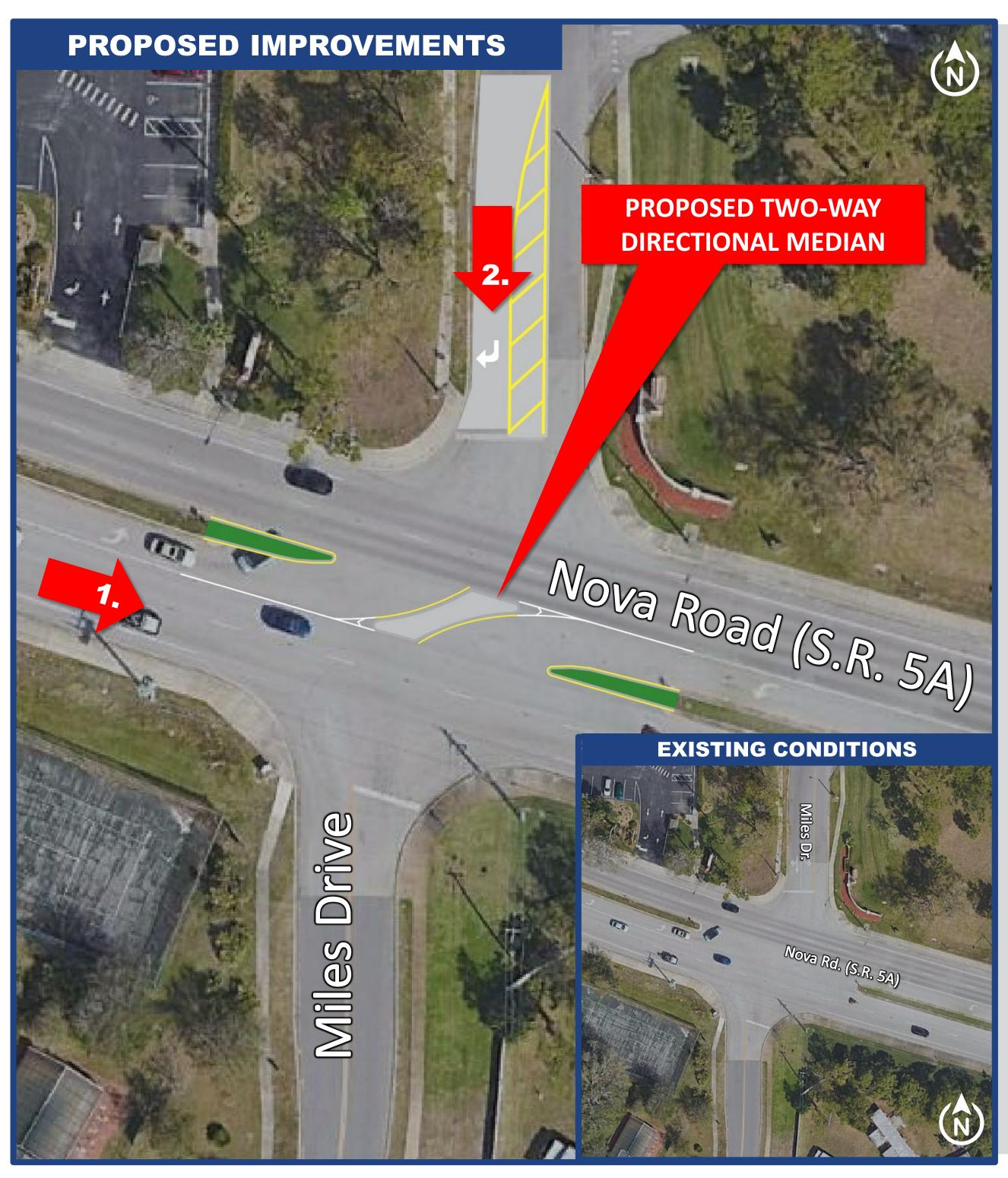










Proposed Improvements



Project Map showing the proposed improvements and viewpoints for the renderings to the right.



Proposed improvements looking eastbound on Nova Road (S.R. 5A), including the construction of a median island, creating a two-way directional median opening.



Proposed improvements looking southbound at Miles Drive, including the construction of a median island, creating a two-way directional median opening. Motorists will only be able to turn right onto Nova Road (S.R. 5A).



Download this exhibit on the project website www.CFLRoads.com/project/992100-4

Volusia County, Florida
Financial Project Identification (FPID) No. 992100-4

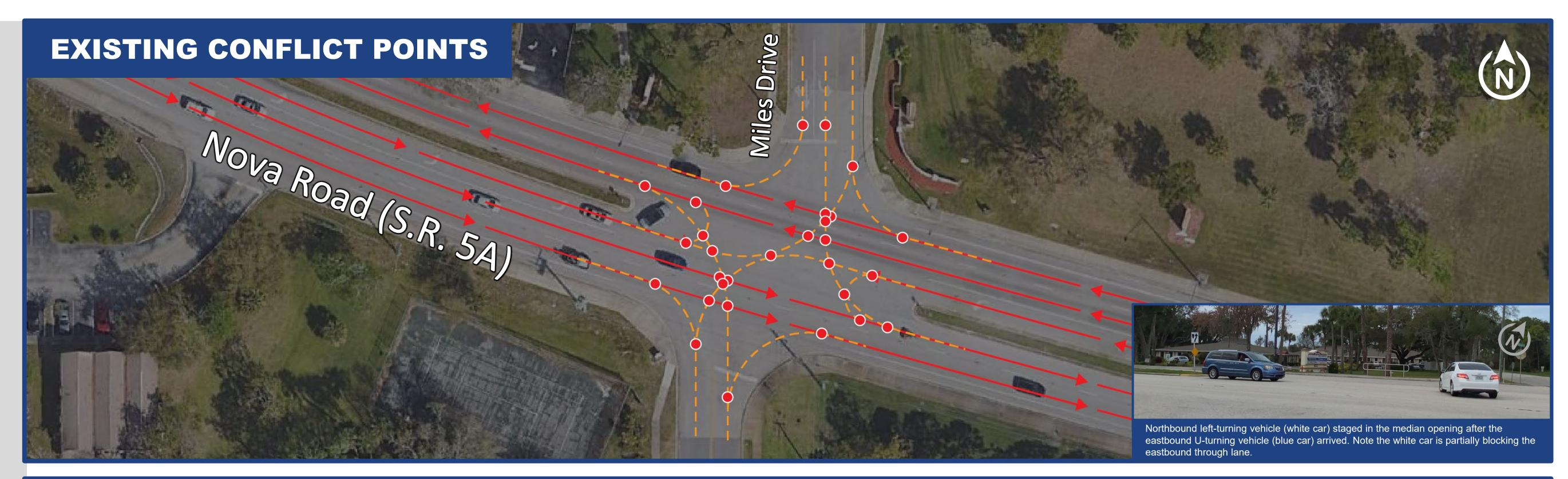


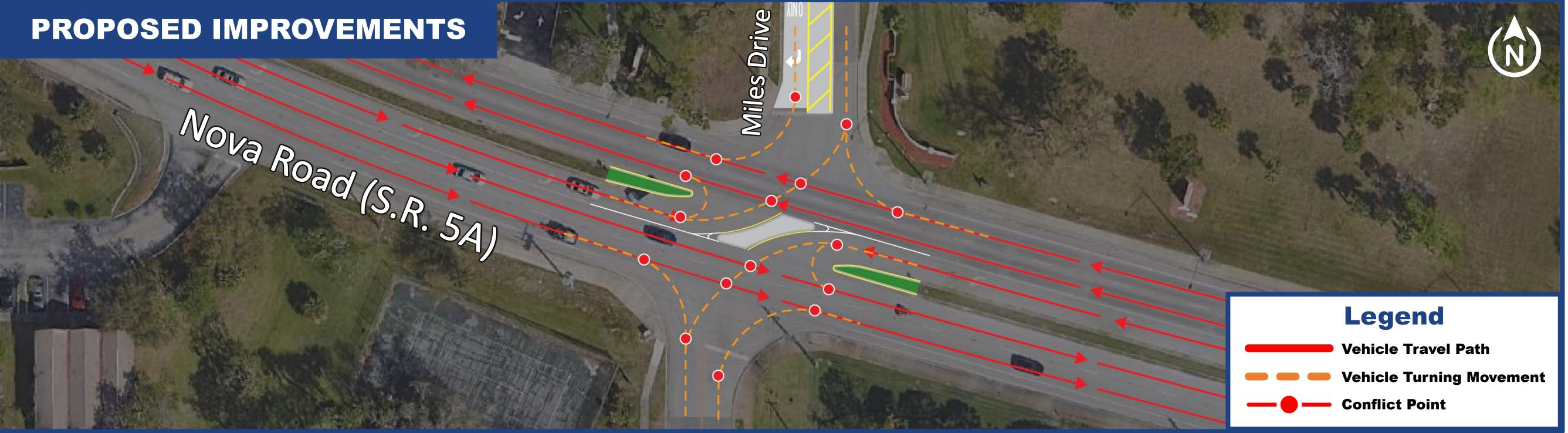
Conflict Points

Conflict points are locations along a roadway where the paths of two vehicles can legally cross just not at the same time. Each conflict point is a location where a crash can occur.

Currently, there is a full median opening at the intersection of Nova Road (S.R. 5A) and Miles Drive. Drivers staged in the median intending to turn northbound or southbound cannot clearly see approaching eastbound or westbound vehicles on Nova Road. While waiting to turn, drivers can block the inside through lane of Nova Road. Eastbound or westbound left-turning drivers can block the sightline for northbound or southbound leftturning drivers who had staged in the median opening.

The proposed improvements aim to reduce these points of conflict.







Download this exhibit on the project website www.CFLRoads.com/project/992100-4

Volusia County, Florida
Financial Project Identification (FPID) No. 992100-4

