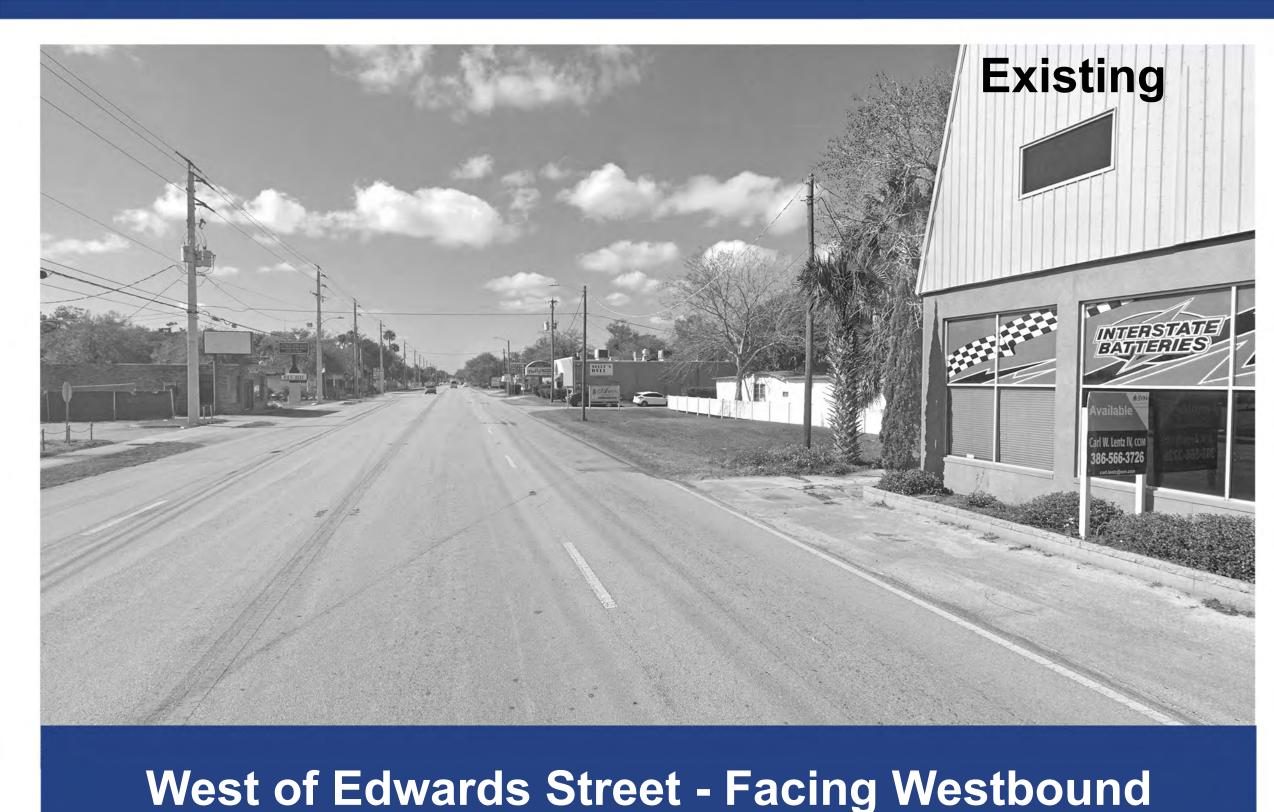


MASON AVENUE (S.R. 430) CORRIDOR PLANNING STUDY

From N. Clyde Morris Boulevard to N. Beach Street


FM Number 446756-1

Typical Section Renderings




Potential Shorter-Term Improvements

- Improvements included as part of an upcoming FDOT resurfacing project, scheduled for construction in 2024
- Traffic signal improvements, such as the addition of mast arms and upgraded pedestrian signals
- Addition of intersection/crosswalk lighting
- Hardened centerline (e.g., inside curb with added delineators)
- Raised mid-block crossings, with pedestrian hybrid beacon, in-pavement lighting, and flashing signage (*)
- Accessible Pedestrian Signals (APS) audible push button technology
- Construction of sidewalk, where one does not exist (*)
- Rain gardens (*)
- Landscaping opportunities
- Consolidate, combine, and/or modify driveways
 - (*) Improvement shown graphically within proposed rendering



West of Edwards Street - Facing Westbound



Potential Longer-Term Improvements

In addition to the shorter-term improvements listed above, the following improvements will be implemented:

- Moving existing outside curb or adding new curb (*)
- Reconstruction of the drainage system (*)
- Construction of 10-foot shared-use paths on both sides of the roadway (*)
- Raised intersections/crosswalks with bollards (*)
- Adding tree grates (*)
- Enhanced landscaping opportunities
- Consolidate, combine, and/or modify driveways
 - (*) Improvement shown graphically within proposed rendering

